Chartering in Groatia

Why Groatie? • Where is Groatia? -What to Expect? The Dalmatian Coast Popular Destinations General Information • Chartering 2 • Itineraries • • •

Copyright Rod Witel 2012





Lopography



What to Expect

- Line of sight navigation
- Clear blue, warm salty water
- Weak currents, Tides 5"-19"
- Rocky/pebbly beaches
- Rocky/grassy sea bottom

- Many caves and coves
- Deep Anchorages
- Bland marine life/snorkeling
- Many charter companies
- Holding tanks not used

he Dalmatian Coast



Central/Southern Dalmatia



Central/Southern Dalmatia



Central/Southern Dalmatia









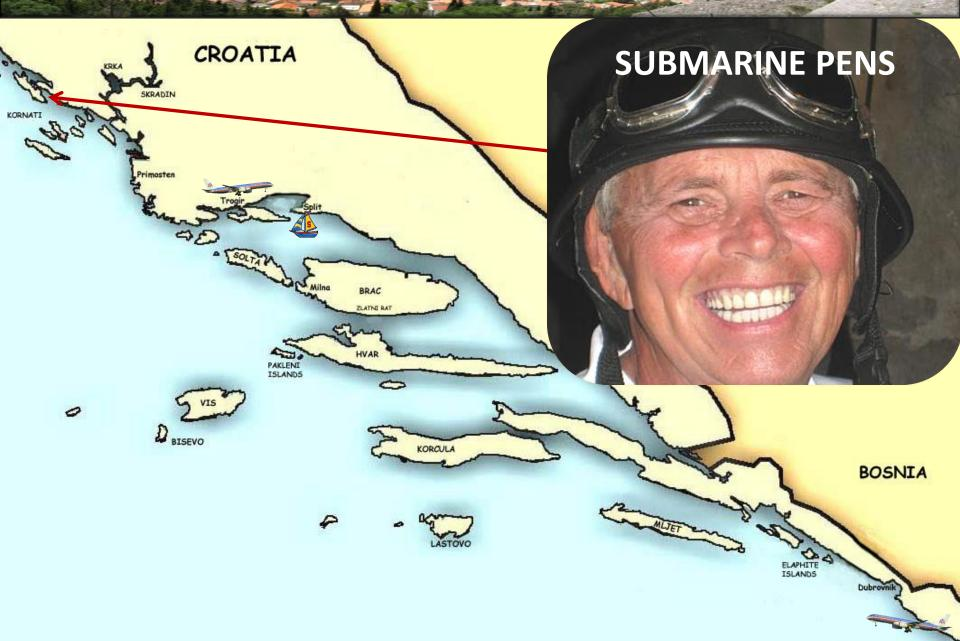




































































Popular Destinations CROATIA **HVAR** SKRADIN KORNATI SO Primosten 40 SOLTA BRAC HVA PAKLENI 0 0 D BISEVO KORCULA BOSNIA P MLJET LASTOV ELAPHITE ISLANDS





























opular Destinations CROATIA MLJET SKRADIN KORNATI Primosten 40 SOLTA BRAC ZLATNI RAT HVAR PAKLENI 0 0 D BISEVO KORCULA BOSNIA P ELAPHITE ISLANDS LASTOV





















listory **Language & Time** •Currency ·AC/DC •Transportation Felephony **Climate** Cruisine Guide Cierts • Communications

- Kingdom of Serbs, Croats and Slovenes became Yugoslavia in 1931
- Ruled by Marshal Josip Broz Tito f for 30 years
- Croatian War of Independence
 1991 1995



History -Language & Time •Currency ·AC/DC •Transportation ·Telephony **Climate** Cruisinej Guid Citaris • Communications

- The official language is Croatian. Most everyone speaks English. Menus are typically in English, German, Italian and Dutch.
- Croatia time is 9 hours ahead of California. CET – Central Europe Time
- July & August busiest
- Legal drinking age is 18.

• Croatian Flag



History -Language & Time •Currencey ·AC/DC •Transportation ·Telephony **Climate** Cruising Guid Cientis •Communications

Recently moved to Euro.

 Credit cards accepted on mainland and larger island not at small businesses on smaller islands

History -Language & Time •Currency ·AC/DC •Transportation Felephony **Climade** Cruisine Guid Cierts • Communications

• Croatia voltage is 220V/50Hz.

- Devices with transformer like cell phones and laptops only require a two round prong adapter to plug in AC receptacles.
- Devices with no transformers like hairdryers and curling irons require a transformer with 2 round prongs.

 You will need a 12V to 220V Inverter to power AC devices on a boat



History -Language & Time •Currency ·AC/DC Transportation • relephony ·Clinale Cruising Guides Cients • Communications

- Southbound train service ends at Split
- Buses available everywhere
- Ferries connect major mainland cities to most islands
- Car and scooter rentals available on mainland and most larger islands



History -Language & Time •Currency ·AC/DC •Transportation • relepiony •Climate Cruising Guid Citaris • Communications

 You will need a GSM enabled cell phone. Country code is +385



- 1. bring your GSM phone set up for international roaming (expensive)
- bring your unlocked GSM phone and buy a SIM card in Croatia. (inexpensive, won't have # till you get SIM card)
- **3.** Rent GSM phone in USA (watch out for hidden extras)
- 4. Buy GSM phone & SIM card with # in USA than pay only for calls. www.Eurobuzz.com \$29

History •Language & Time •Currency ·AC/DC •Transportation • **Telephony** ·Clintale •Cruising Guides Cients • Communications

• Avg Split Air Temp: (Fahrenheit)

J	F	М	Α	М	J	J	Α	S	0	N	D
45	46	50	55	64	70	77	75	70	63	54	48

• Avg Split Water Temp: (Fahrenheit)

J	F	М	Α	Μ	J	J	Α	S	0	Ν	D
55	55	57	59	63	72	73	75	72	70	64	59

Avg Split Precipitation (inches)

J	F	Μ	Α	Μ	J	J	Α	S	0	N	D
3.3	2.7	3.0	2.6	2.2	2.0	1.1	2.0	2.4	3.1	4.3	3.9

History -Language & Time •Currency ·AC/DC •Transportation • **Telephony** ·Climate Cruising Guides Citaris Communications

• Avg Split Winds: (knots)

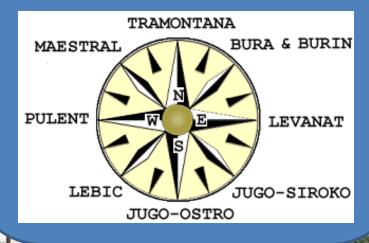
10

13

Summer – light & variable morning 5-20 knots afternoon Bura – strongest Nov-Mar Maestral - typical in summer

0

10




History -Language & Time •Currency ·AC/DC •Transportation Felephony ·Clinale Cruising Guides Citaris • Communications

• Croatia Cruising Companion by Jane Cody and John Nash. \$33

 Adriatic Pilot by Trevor and Dinah Thompson \$131





History -Language & Time •Currency ·AC/DC •Transportation relephony •Climale Cruising Guides Citaris •Communications

• Imray M234 Split to Dubrovnik 1:220,000 WGS 84 \$24



• IALA-A (green right returning)







History -Language & Time •Currency ·AC/DC •Transportation Felephony elinale Cruising Guides Cients ·Communications

• Distress: VHF ch 16

• VHF Weather: North Adriatic Pula - VHF ch 73 Reijeka - VHF ch: 69 Middle Adriatic Split – VHF ch: 67 South Adriatic Dubrovnik – VHF ch: 73

• Internet Weather:

State Hydrometeorological Institute at www.meteo.hr



- Many charter companies to choose from
- Bareboat, flotillas and crewed boats available.
- Monohulls are in the majority but catamarans and power boats are available
- Most boat are in-mast furling
- Some charter companies charge extra for dinghy engine, cleaning boat and snorkel gear rental. Some companies require you to refuel when returning boat.
- Basic provisions vary between charter companies
- Boat must be returned by 8-9 AM so you usually have to return the night before.

- Croatian charter companies require:
 - 1. International Sailing License with VFH qualifications. i.e. US SAILING Int'l Proficiency Certificate \$25.
 - 2. Sailing resume containing:
 - a. sailing/anchoring experience
 - b. Sailing school accreditations
 - c. Boat handling experience (size)
 - d. Chartering history, boat ownership
 - e. Long distance/offshore experience
 - f. 1st mate information





 ACI Marinas – 21 modern, high quality marinas. http://www.aci-club.hr ~\$90 including water and AC. Catamarans can be charged for two births!!
 Expect to pay a 10% surcharge in July & August
 Smaller marinas charge less than ACI Marinas.

- Town quays usually free. Water and/or AC sometimes available
- Restaurant docks expected to eat at restaurant. Water and/or AC sometimes available

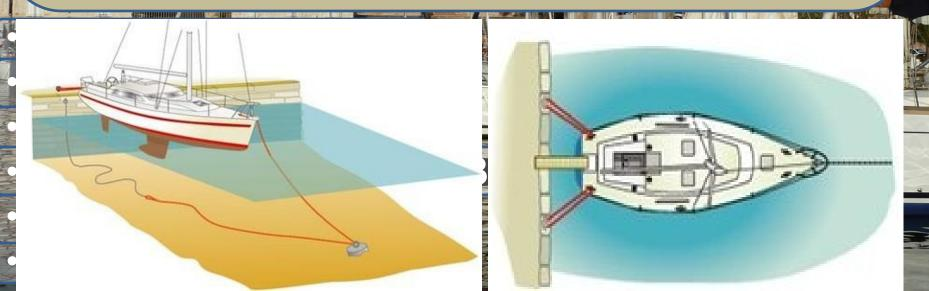


- Some larger cities and National Parks will charge you \$15-\$50 to anchor or take a mooring ball which usually includes allowing you to fill your water tanks the next morning
- Anchorages can be steep and deep with rocky/grassy bottom. Type of anchor is important.
- Watch for fishing nets. Doh!



Modified Med-moor (stern in, no anchoring required)

- 1. Attach fenders to port and starboard topsides and the stern.
- 2. Attach port and starboard stern lines ready to be thrown.
- 3. Back into quay.
- 4. On the windward side, use MOB pole to grab lazy line from dock helper, walk it to the bow and tie off on windward bow cleat
- 5. Throw windward stern line to dock helper who will thread it through a ring and hand it back to you. Tie line to windward stern cleat. Repeat for leeward side.
- 6. Connect passarelle between cockpit and dock



September 2011 www.sunlife.hr 2 person, 14 day, Split to Dubrovnik 38'/3/2 2006 Elan Mono \$ 5838 (\$2919 p/p)



September 2011 www.sunsail.com 3 person, 14 day, Flotilla, Kremit to Kremik 39'/3/1 Benateau Mono \$ 7075 (\$2358 p/p)



tineraries



One Last Look





SUMMARY

Well worth the travel and expense

- Beautiful natural and man made wonders
- Easy line of sight navigation
- Warm, clear clean water
- Safe and friendly environment
- Food & wine better than expected
- Max Winds: 3 days 15-22, 11 days 10-12
- Warmer & drier September than normal

Chartering in Groatia

Why Groatie? • Where is Groatia? -What to Expect? The Dalmatian Coast Popular Destinations General Information • Chartering 2 • Itineraries • • •

Copyright Rod Witel 2012